Town of Essex Inland Wetlands and Watercourses Commission Revised 3/9/2022

Application # 22-07 Date received by Office 5/3/22 Fee 60.00 Owner of Record Essex Land Trust Inc. Home Address Mailing Address: P.O. Box 373, Essex, CT 06426 Work: Phone: Home/Cell Applicant's Name: Town of Essex Home Address 29 West Main Street, Essex, CT 06426 Mailing Address: 29 West Avenue, Essex, CT 06426 Work: 860-767-4343 Phone: Home/Cell Applicant's interest in the land if the applicant is not the property owner_____ Location of Property by Street & Village Address: Lot 069 Lot Size 2.63 Ac VR Map 57 District Check applicable activities occurring in or within 100 feet of wetlands and/or watercourses: Construction of a structure(s) Discharge Other site development work Pond creation/dredging Tree removal Deposition or removal of material Dam maintenance Stream altering/channelization Subdivision/Resubdivision Other Nature of Request: Explain in detail the extent of any activity checked above, the type of material, and the equipment to be used to complete project. (Use additional sheets if necessary.) Proposed to create a gravel parking area for 4 cars at the trail head of the Millrace. Area will be excavated to remove the topsoil and one ft of the subsoil then filled with gravel to make a parking area. 2 weeks Estimated length of time for project: Note: 1) TO BE ACCEPTED BY THE LAND USE OFFICE. THIS APPLICATION MUST BE COMPLETED, SIGNED, AND SUBMITTED WITH THE REQUIRED FEE(S) AND MAP(S) PREPARED IN ACCORDANCE WITH THE APPLICABLE REGULATIONS. 2) THE SUBMITTAL OF THIS APPLICATION CONSTITUTES THE PROPERTY OWNER'S PERMISSION FOR THE COMMISSION OR ITS STAFF TO ENTER THE PROPERTY FOR THE

3) I HERBY AGREE TO PAY ALL ADDITIONAL FEES AND/OR ADDRESS SUCH COSTS

DEEMED NECESSARY BY THE LAND USE OFFICE AS DESCRIBED IN PART THREE OF THIS

PURPOSE OF INSPECTION.

APPLICATION.

inland wetlands and/or watercourses? No inland wetlands or watercourses will l	in connection with this application to avoid altering
ACTIVITY LOCATION (Map with sufficient deta	ail must be submitted as a part of the application)
Approximate number of acres of wetlands (or po Approximate area of inland wetlands to be altered	
Approximate length of watercourse(s) on the pro Approximate length of watercourse(s) to be alter	operty: 800 ft +/- (Falls River) red: 0
Approximate number of acres of upland review a Approximate area of upland review area to be also	area on the property: 1.63 Ac
If known, are vernal pools or tidal wetlands local lf yes, where and how many acres (or portion the	ted on the property? No ereof) on the property?
Is property located within a Special Flood Hazar If yes, where and how many acres (or portion the	rd Area? Yes
Has the property been flagged by a licensed soil If yes, by who, and when?	
Will there be water discharge into wetlands?	Yes
Discharge - Specify Type Stormwater runo	off (sheetflow)
Please complete the attached State Reporting	Form
ADDITIONAL INFORMATION MAY BE R COMPLEXITY OF THE PROJECT.	EQUIRED DEPENDING UPON THE
State the names of all property owners adjace	ent to the subject property:
Name of Adjacent Property Owner	Street Address (include Mailing Address if Different
See Attached	
For large properties, please attach another sheet	if necessary.

Essex Inland Wetlands and Watercourses Commission Application

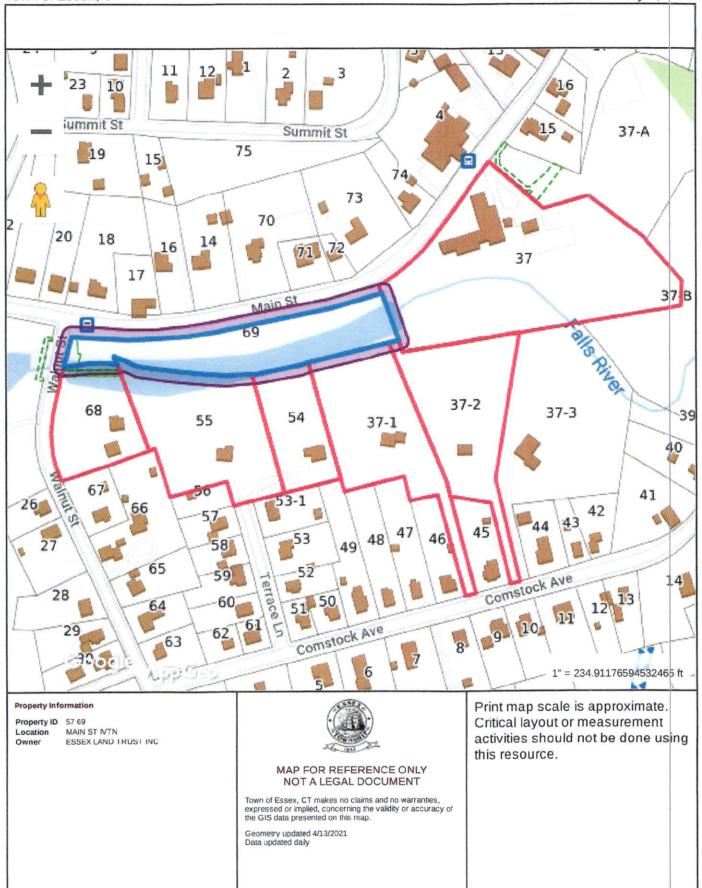
CERTIFICATION:

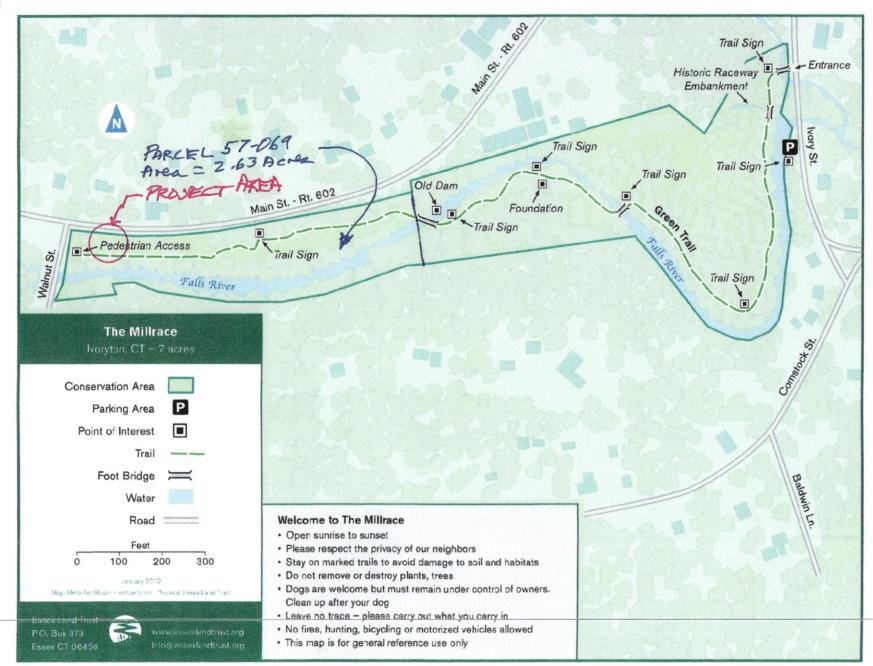
The applicant understands that this application is to be considered complete only when all information and documents required by the Commission have been submitted. The undersigned warrants the truth of all statements contained herein and in all supporting documents according to the best of his/her knowledge and belief. Permission is granted to the Town of Essex Inland Wetlands and Watercourses Commission and its agent(s) to walk the land, at reasonable times, and perform those tests necessary to property review the application, both before and after a final decision has been issued.

Applicant's Signature	2012	Date 3/	3/22
Agent for Applicant: Robe	ert L. Doane, Jr., P.E	., L.S.	
Owner's Signature Agent for Owner: Robert	L. Doane, Jr., P.E., I	Date 5/3/22	
Commission Action	Approved	Denied	Date
Agent Action	Approved	Denied	Date

ADJOINERS MILL RACE PARKING

ID	Site Address	Owner Name	Owner Address	Owner City	St	Zip
57-055	11 TERRACE LA	CLARK JACQUELINE M	1429 RED VILLAGE RD	LYNDONVILLE	VT	05851
57-037-01	53 COMSTOCK AVE	TUBBS WILLIAM J & GAIL L	53 COMSTOCK AVE	IVORYTON	CT	06442
57-068	7 WALNUT ST	MAYNARD LAURA M & DAVID W IV	P.O. BOX 166	IVORYTON	CT	06442
57-037-02	49 COMSTOCK AVE	MCPHERSON PATRICK F JR & THERESA J	49 COMSTOCK AVE	IVORYTON	CT	06442
57-037	126 MAIN ST IVTN	MUR PROPERTIES LLC	11 BECKWITH LN	OLD LYME	CT	06371
57-054	9 TERRACE LA	BAUER MONICA AND NICHOLS KENNEDY C	9 TERRACE LA	IVORYTON	CT	06442









GIS CODE #:			_				_	-
-------------	--	--	---	--	--	--	---	---

79 Elm Street • Hartford, CT 06106-5127

www.ct.gov/deep

Affirmative Action/Equal Opportunity Employer

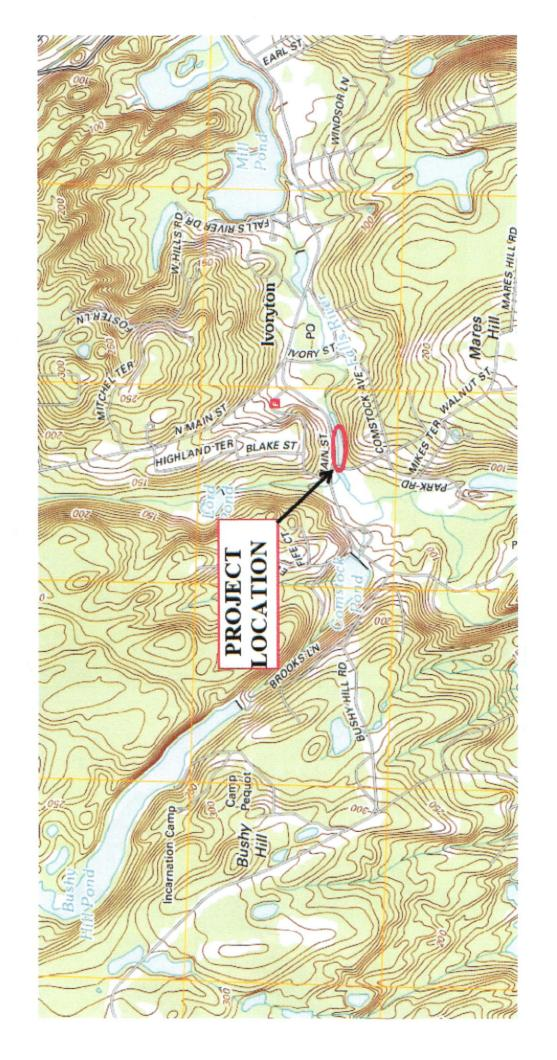
Statewide Inland Wetlands & Watercourses Activity Reporting Form

Please complete this form in accordance with the instructions on pages 2 and 3 and mail to:

DEEP Land & Water Resources Division, Inland Wetlands Management Program, 79 Elm Street, 3rd Floor, Hartford, CT 06106

Incomplete or incomprehensible forms will be mailed back to the inland wetlands agency.

1.	DATE ACTION WAS TAKEN: year: month:
2.	ACTION TAKEN (see instructions - one code only):
3.	WAS A PUBLIC HEARING HELD (check one)? yes no
١.	NAME OF AGENCY OFFICIAL VERIFYING AND COMPLETING THIS FORM:
	(print name) (signature)
	PART II: To Be Completed By The Inland Wetlands Agency Or The Applicant
i.	TOWN IN WHICH THE ACTIVITY IS OCCURRING (print name):
	does this project cross municipal boundaries (check one)? yes \(\square\) no \(\subseteq \)
	if yes, list the other town(s) in which the activity is occurring (print name(s)):
	LOCATION (see instructions for information): USGS quad name: or number:99
	subregional drainage basin number:
	NAME OF APPLICANT, VIOLATOR OR PETITIONER (print name): Town of Essex Site Place and Target
	NAME & ADDRESS OF ACTIVITY / PROJECT SITE (print information): Site Plan prepared for Essex Land Trust
	briefly describe the action/project/activity (check and print information): temporary permanent to description: Construct parking area for trail head on open space
).	ACTIVITY PURPOSE CODE (see instructions - one code only):
	. ACTIVITY TYPE CODE(S) (see instructions for codes):1,9,12
	WETLAND / WATERCOURSE AREA ALTERED (see instructions for explanation, must provide acres or linear feet):
	wetlands: 0 acres open water body: 0 acres stream: 0 linear feet
2	. UPLAND AREA ALTERED (must provide acres): 0.1 acres
3	. AREA OF WETLANDS / WATERCOURSES RESTORED, ENHANCED OR CREATED (must provide acres):
	ATE RECEIVED: PART III: To Be Completed By The DEEP DATE RETURNED TO DEEP



.